Linking Water Framework Directive and Floods Directive Methodologies and tools to support better analysis and integration

The WFD-FD: An Executive Information System to Support Integrated Planning and Management in a Web-based, Shared Environment



Gaia Checcucci General Secretary Arno River Basin Authority

Rome, October 9th 2014

River Basin Management Plan Updating Process

Updated Drivers, Pressures and Impacts assessment

> WBs Updated Environmental Status

Revised and updated Programme of Measures

Exemptions to Environmental Objectives River Basin Management Plan: how to update it





Many different data sources	ISTAT Regions Threats Local authorities
Reporting 2016	Sheets complexity
No links between pressures, impacts and environmental status	Unknown cause-effect mechanism Influence of the hydrological conditions
Unjustified application of exemptions	Unclear choices
Unknown efficiency and effectiveness of the PoM	Unknown cause-effect mechanism
Lack of a watershed approach to WBs management	SWBs network hierarchical pattern Interaction between SWBs and GWBs

Many different data sources Reporting 2016	A common, shared Geo- dataBase	Needs
No links between pressures, impacts and environmental status Unjustified application of exemptions Unknown efficiency and effectiveness of the PoM	Data-driven analysis of cause-effect mechanisms	
	An holistic vision	

A common dashboard to share information sets

Quantitative description of the impacts

Clear visualization of the links among water bodies

Clear visualization of the links among pressures, status and measures

A quantitative definition of measures

Solution WBs **Chracterization** Drivers Pressures **Status Hydrological** conditions Measures

Open source tools	PGsql/PostGIS geoDB Web-based interface
Standard Tables and Layers	WISE & reporting 2016
Common Hydrological Parameters	WEI + E-flows WG results
Classification of the Magnitude of Pressures	Pressures' Number Pressures' Intensity
Classification of the Magnitude of Measures	Measures' number Measures' impacts appraisal Measures' costs

A common Reference Unit for WFD-FD – EIS Dashboard

Adoption of a single and shared Water Body Sheet in compliance with the WFD and FD

WB Characterization

Each WB is geo-referenced

Each WB is connected nagement Plan (upstream/downstream)

Waterbody sheet

River Basin Management Plan

Water Body

sheet

General Code CI N002AR083fi1 Information WISE code IT09CI N002AR083fi1 WB Name FIUME BISENZIO MONTE Location Subunit ARNO Region TOSCANA Basin Arno Sub-basin Bisenzio Characteristics Category Fiumi 10SR3N Type Naturale Typology Basin area 104.6 [sq.km] Directly drained 83.5 area [sq. km] Links POT-N_01 (APOT_SW) CI_N002AR083fi1 (P) Protected areas [CI_N002AR488fi], [CI_N002AR450fi] Upstream WB Downstream WB [CI_N002AR083fi2] Connected GW [99MM931] Corpo idrico delle Arenarie di avanfossa della Toscana nordorientale - zona dorsale appenninica



Geographical localization

RBMP web GIS cartography

Drainage area of each WB



Drivers and Pressures: links between WFD / FD – EIS Dashboard


Updated detection of drivers, pressures and impacts

> Population Density Trend

Pollutants (hazardous substances)

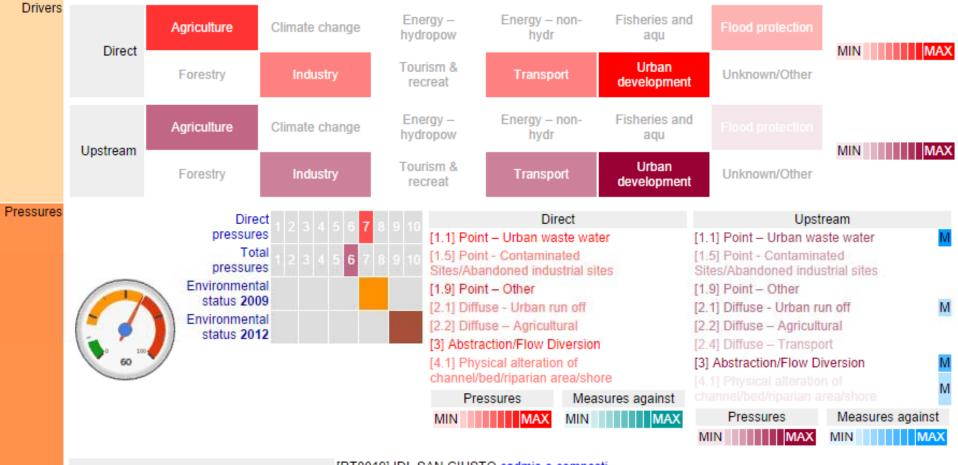
Assets at Risk (Infrastructures)

Hydromorphological changes



Drivers and Pressures: links between WFD / FD – EIS Dashboard

Our choice: appraisal of the relevance of drivers and pressures



Hazardous substances

[RT0019] IDL SAN GIUSTO cadmio e composti [RT0019] IDL SAN GIUSTO piombo e composti [RT0019] IDL SAN GIUSTO cromo totale [RT0019] IDL SAN GIUSTO nichel e composti

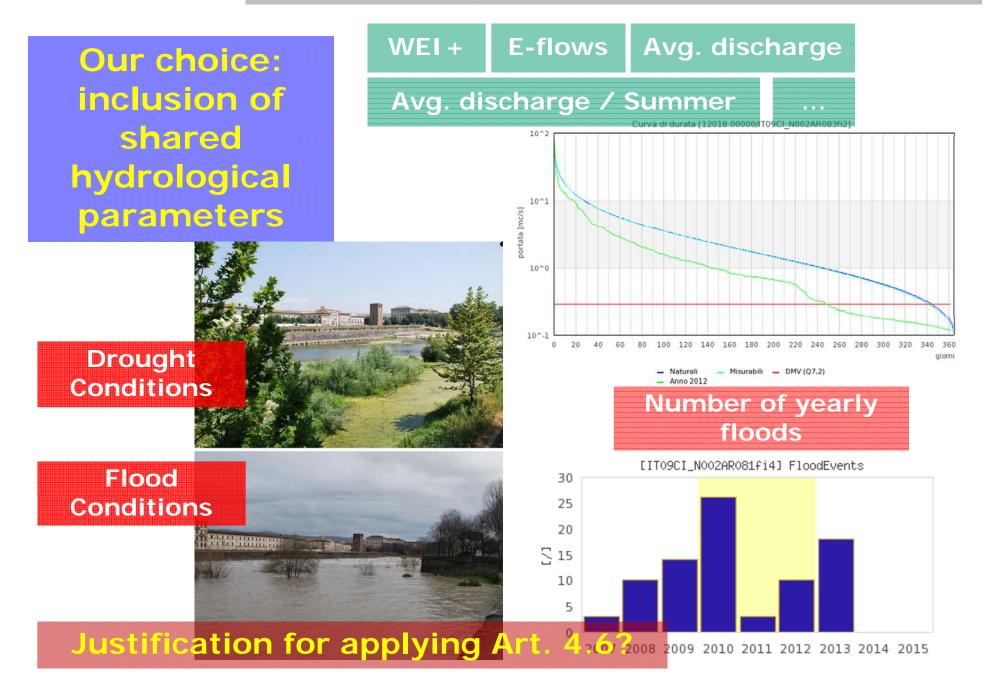
Environmental Status: EIS Dashboard

Our choice: update of ecological and chemical status and monitoring results

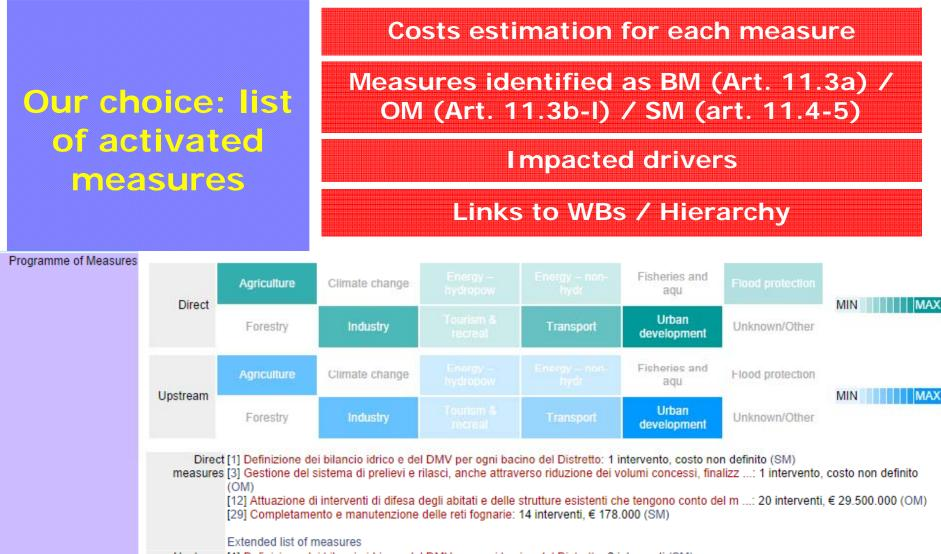
Global Status trend		
Ecological status trend	Monitoring yearly values	
Chemical status trend		
Diffuse pollutants Hazardous substances	WISE	

	Hazardous substances	[RT0750] IDL CANTAGALLO tricloroetilene [RT0750] IDL CANTAGALLO tetracloroetilene			
	Status	2009	2012	2015	
		moderate	poor		
	Monitoring	Corpo idrico ECO poor CHEM not good			
		2010 2011 2012 2013 2014 2015			
		MAS-125/IT09S1287	ECO CHEM		
		Diffuse pollutants' 4- nonilfenolo' arsenio		(k)fluoranthene, cromo totale	
		Diffuse pollutants: 4- nonifenolo; arsenico; arsenico; benzo(1,2,3-od)pyrene; benzo(k)fluoranthene; cromo totale; difeniletere bromato (sommatoria congeneri 28, 47, 99, 100, 153 e 154); mercurio e composti; nichel e composti; piombo e composti; tetracloroetilene; tributilstagno composti (Tributilstagno catione); triclorometano			
	GES objective by	2015	2021	2027	

Objective Setting: EIS Dashboard



Programme of Measure: EIS Dashboard



Upstream [1] Definizione dei bilancio idrico e del DMV per ogni bacino del Distretto: 2 interventi (SM)

measures [3] Gestione del sistema di prelievi e rilasci, anche attraverso riduzione dei volumi concessi, finalizz ...: 2 interventi (OM)

[19] Applicazione della disciplina degli scarichi delle acque reflue (trattamento di tipo secondario o tr ...: 1 intervento, € 1.350.000 (BM)

[29] Completamento e manutenzione delle reti fognarie: 6 interventi (SM)

Extended list of measures

Natural Water Retention Measures - Links between WFD / FD

Our choice: NWRM Bioengineering





Efficiency and effectiveness appraisal as regards to WB quality

Efficiency and effectiveness appraisal as regards to flood protection

Sustainability



Programme of Measure - Links between WFD / FD

FRMP Reference Unit

FRMP Knowledge base

FRMP PoM



RBMP Reference

RBMP Knowledge base

RBMP PoM

"Win-Win" Measures





Urban stream control works



http://www.appenninosettentrionale.it

Thank you!